

Weybridge-New Haven BF 032-1(19)

Public Information Meeting Traffic Control

Vermont Route 17 – Bridge #8 over Otter Creek May 2, 2018



Introductions

Carolyn W. Carlson, P.E.

VTrans Senior Structures Project Manager

Bob Suckert, P.E.

VTrans Resident Engineer

David Peterson, P.E.

VTrans Design Engineer

Michael Swartz, E.I.

VTrans Design Engineer

Jennifer Lacy, E.I.

VTrans Design Engineer

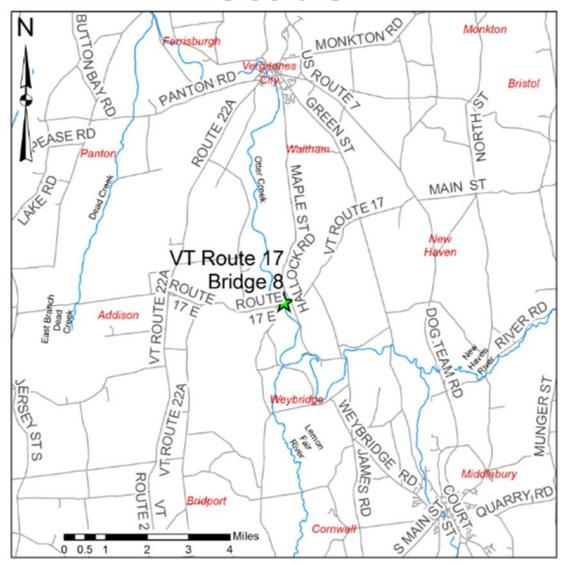


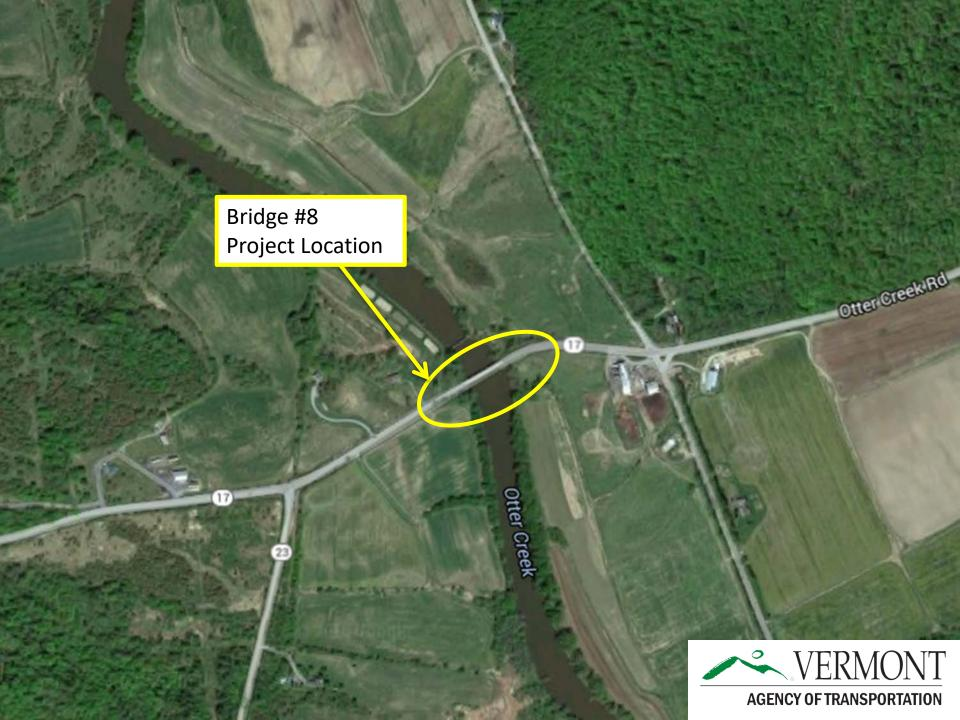
Purpose of Meeting

- Provide overview of bridge replacement project
- Discuss Route 17 bridge closure and detour
- Tentative construction schedule
- Provide an opportunity to ask questions and voice concerns



Location






Existing Conditions

- Substandard width (9' travel lane/1' shoulder)
- Substandard bridge railing
- Substandard bridge lane and shoulder widths
- Substandard horizontal alignment for posted
 45 mph speed limit
- Overall condition of bridge reported as Fair per May 21, 2015 Inspection Report



Existing Bridge Information



- Roadway Classification: Rural Minor Arterial
- Bridge Type: 3 Span Rolled Beam, Concrete Deck with Pavement
- Constructed: 1934
- Ownership: State of Vermont

Fascia Concrete Failure



Underside of Deck



Construction To Date

➤ Cofferdam installed around pier









Construction To Date

- Pier constructed to temporary elevation
- > Removal of cofferdam









Construction Prior to Closure

- Contractor back on site May 14th
- Erosion control measures installed for duration of project
- Single lane closures for pile installations
 - May 16 May 22
- Install containment under bridge for demolition
- Traffic control plan signs and portable changeable message signs installed





Construction Schedule and Timeline

- ➤ Bridge Closed to Traffic Monday June 4th, 2018
- ➤ Bridge Open to Traffic Friday August 3rd, 2018
- ➤ Project Completion October 12th, 2018
- ➤ Landscape Completion June 1st, 2019
- ➤ Contract Completion Oct 4th, 2019

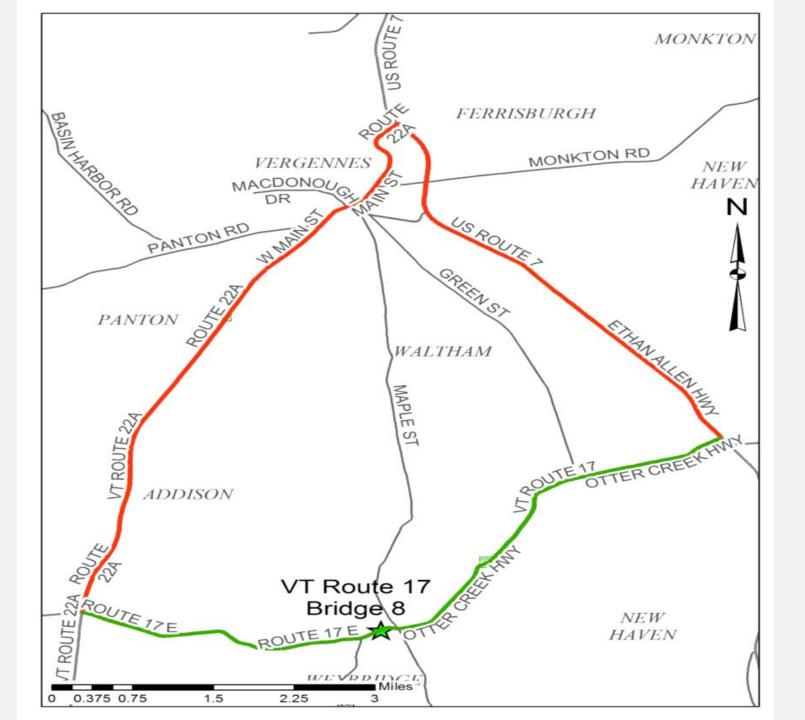


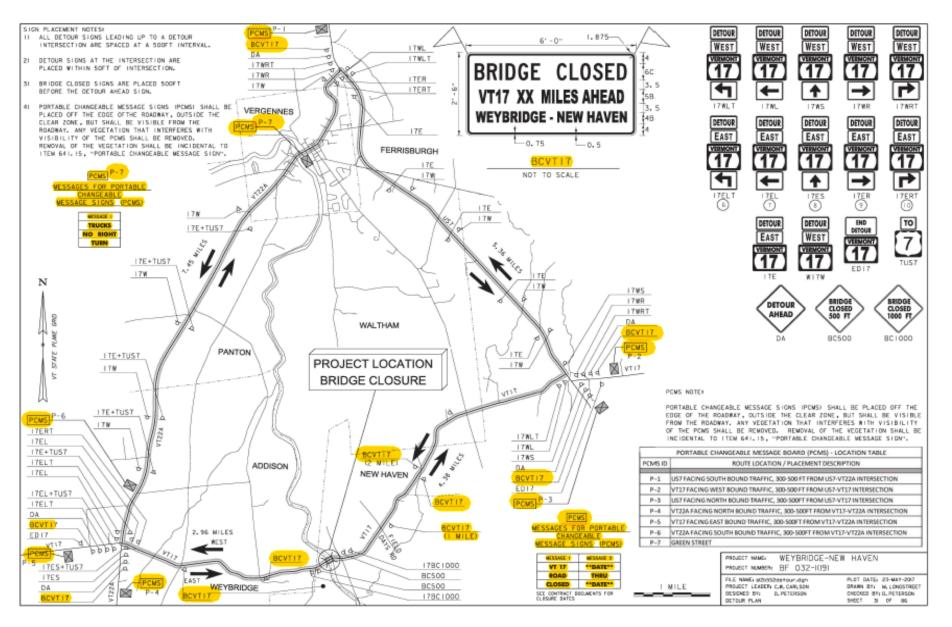


Maintenance of Traffic

- >VT Route 17 closed to traffic
- From west end of detour:
 - ➤ Travel west on VT 17 to Route 22A
 - ➤ Travel north on VT Route 22A through Vergennes
 - ➤ Travel south on US Route 7 to VT Route 17
 - ➤ Continue east onto VT Route 17

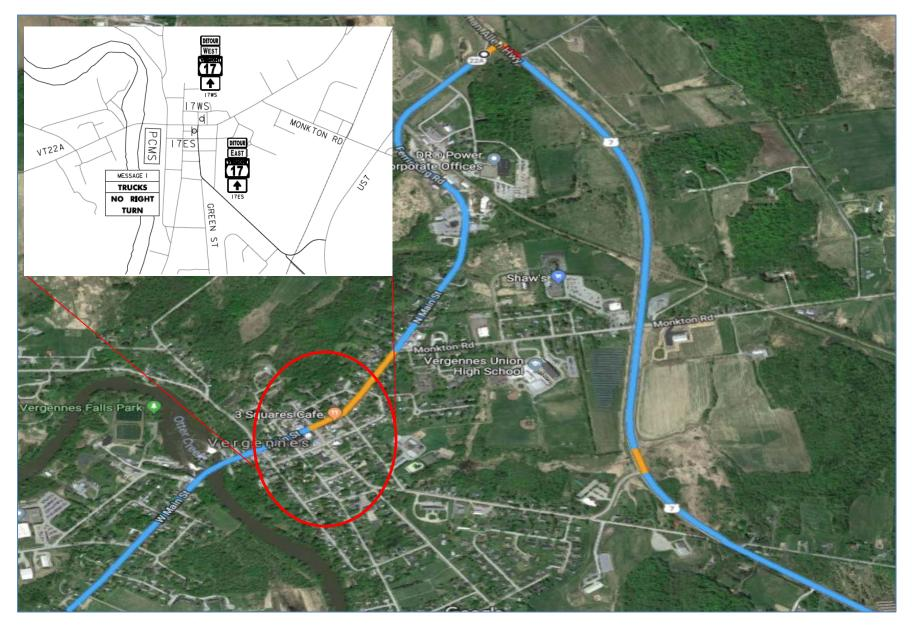












Detour Through Vergennes VERMONT



Traffic Study

Intersection	Description	Existing LOS	Detour LOS
VT 22A/ VT 17	Two-way stop-controlled; west of Bridge 8 in Addison	Α	Α
VT 22A (Main Street) / Green Street	Signalized; downtown Vergennes	Α	В
US 7 / VT 22A	Signalized; north of Vergennes in Ferrisburgh	А	В
US 7 / VT 17	One-way stop-controlled; east of Bridge 8 in New Haven	Α	Α

Table 1: Intersection Summary – Existing and Detour Level-of-Service (LOS)

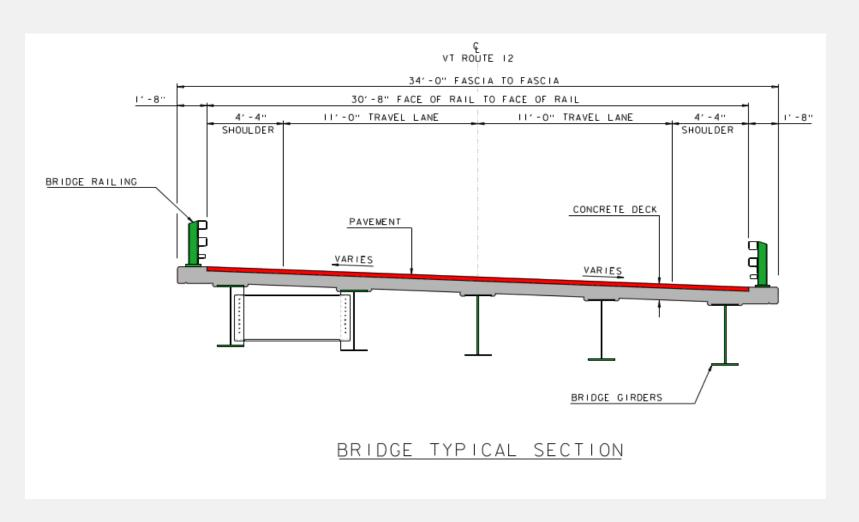


Work to be Done to Complete Closure

- Permanent bridge superstructure and substructure constructed
- New approach slabs, bridge and approach rails installed
- > All courses of pavement, guardrail, signs and final line striping completed



Typical Section







Work after closure period

- ➤ Install new road signs
- ➤ Construct boat launch and parking lot
- Complete landscaping work
















Weybridge-New Haven BF 032-1(19)

Questions and Comments

Vermont Route 17 – Bridge #8 over Otter Creek May 2, 2018

